

Quadra McKenzie Study

Land Use and Housing Focus Areas

January 27, 2024



Land Acknowledgement



The District of Saanich lies within the territories of the lakwanan peoples represented by the Songhees and Esquimalt Nations and the WSÁNEĆ peoples represented by the Tsartlip, Pauquachin, Tsawout, Tseycum and Malahat Nations. The First Peoples have been here since time immemorial and their history in this area is long and rich.



The Purpose of Today's Session is to...



- Provide a high-level overview of the Quadra McKenzie Study process with a focus Quadra Corridor North, Hubs and the interface between developments, parks, open spaces, plazas and trails.
- Share feedback from previous sessions, policy context, policy directions, and ideas to help frame the table conversations; and
- Facilitate conversation and solicit feedback on the proposed focus areas.



Workshop Agenda



- 1. Welcome Presentation
- 2. Facilitated Table Discussions
 - Breakout Round 1
 - Breakout Round 2
 - Breakout Round 3
- 3. Report Back
- 4. Next Steps

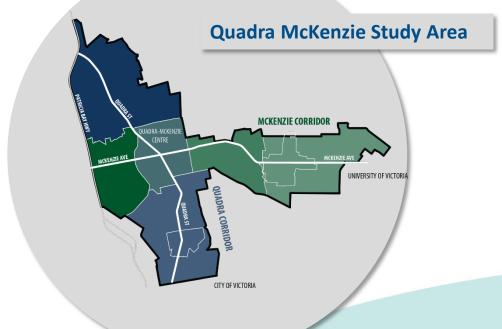


Quadra McKenzie Study Overview

Quadra McKenzie Study

 Developing a plan to guide growth and change over next 20 years focused on land use and transportation.

- Centre, Corridor and Village areas:
 - McKenzie Corridor
 - Quadra Corridor
 - Quadra McKenzie Centre
 - University Centre
 - Four Corners Village





QMS Project Goals





Land Use

Implement Centre, Corridor and Village growth management framework to build compact, livable and sustainable communities.



Transportation & Mobility

Re-design McKenzie Avenue and Quadra Street as *Complete*Streets and enhance the active transportation network.



QMS Project Goals





Housing Diversity, Affordability and Supply

Focus housing growth within Quadra McKenzie Centre, Four Corners Village, and along the Quadra and McKenzie Corridors



Public Realm & Open Space

Support community liveability though a strengthened public realm and a walkable network of parks and amenities




QMS Project Timeline










QMS Project Inputs & Influences















McKenzie Corridor RapidBus Study

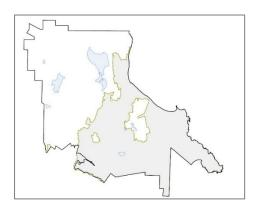




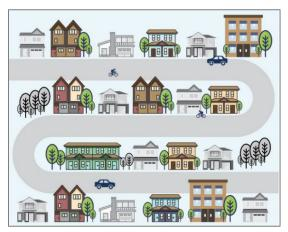




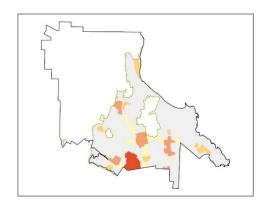
Saanich Official Community Plan (OCP)



Maintain the Urban Containment Boundary




Expand Housing Diversity in Neighbourhoods



Accommodate most New Development in Primary Growth Areas



Make Saanich a 15-minute Community

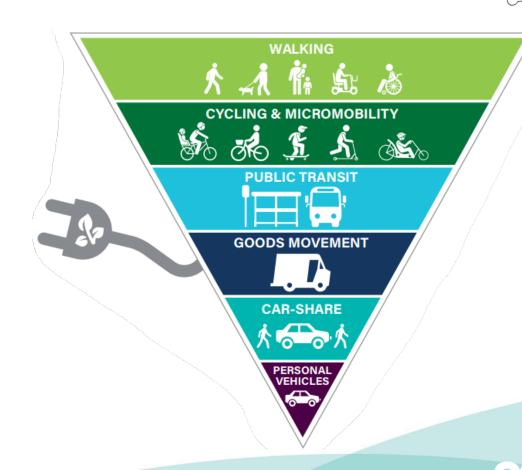




Quadra
McKenzie
Study

Saanich OCP - Transportation


A key direction in the OCP is to prioritize modes within the transportation network based on the Mobility Priority Pyramid by creating exceptional environments for walking and cycling and taking transit to the next level.



Recent Provincial Housing Directions

Quadra McKenzie Study

- 1. Provincial Housing Targets
- 2.Small-scale Multi-unit Housing
- 3. Transit-Oriented Development





Provincial Housing Targets - Totals



Provincial housing targets for Saanich 2023–2028

4,610 net new units total

440 units year one
601 units year two
841 units year three
1,163 units year four
1,565 units year five

1,365
net new units
were completed
in Saanich
between
2018-2022.





Small-scale Multi-unit Housing



New small-scale multi-unit housing directions include:

- On lots in all single-family zones, allowing a minimum of one secondary suite or garden suite; and
- On lots within the Urban Containment Boundary (UCB), allowing a minimum of:
 - o 3 units on lots under 280 m²
 - o 4 units on lots over 280 m²
 - o 6 units on lots near frequent transit stops

Ο.

**Zoning must be updated by June 30, 2024

The District's Neighbourhood Homes project will address these directions: Saanich.ca/neighbourhoodhomes





Transit Oriented Development Areas (TODAs)

TODAs are intended to...

- Be areas of mixed-use development around transit stations and bus exchanges; and
- Provide a diversity of housing options and access to a variety of amenities and services, supporting local economic opportunities, and enabling greater mobility options.

The Province has set minimum densities and heights for development located close to transit hubs and frequent transit routes.





Land Use & Transportation

Quadra McKenzie Study

Through this study we have an opportunity to offer a greater land use mix along corridors and to design streetscapes that cater to all modes of transportation - prioritizing active transportation and transit.

By increasing the mix of uses – locating housing, services, amenities, and high-quality public realm closer together – we can reduce the distance people need to travel to meet their daily needs.

Living closer to work, school, daycare, shops, and services leads to an increase in active transportation modes (walking, rolling, cycling, and transit) and reduces dependency on private automobiles – leading to a healthier, more sustainable, and safer community.



Land Use & Transportation



- The District of Saanich and BC Transit are collaboratively exploring opportunities to better integrate future land use and transit service within the Quadra-McKenzie area.
- BC Transit is conducting a Tillicum-McKenzie Transit Corridor Plan in 2024, which will explore transit network improvements along corridors connecting Uptown and UVIC, including Cedar Hill X-Road
 - Large sections of Cedar Hill X-Road (Blenkinsop Rd. to Poplar Ave., University Dr. to Cadboro Bay Rd.) are currently without all-day transit service, and the current land use is not conducive to supporting frequent transit service levels
- Land use decisions from Saanich's QMS study will help inform the service options BC Transit considers in the upcoming Tillicum-McKenzie Corridor Plan process





What We Heard

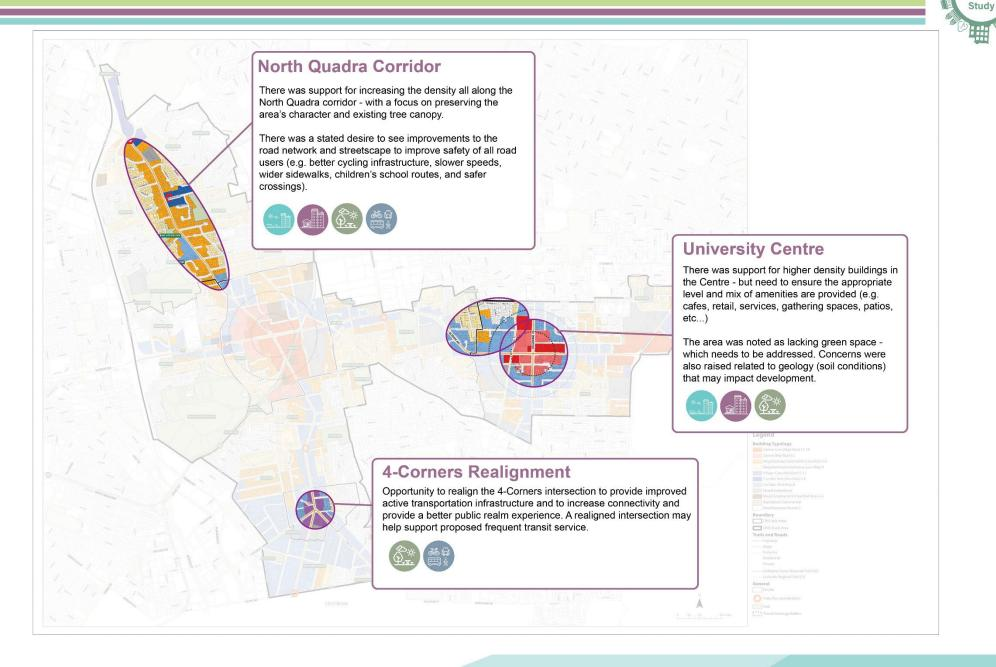
Quadra McKenzie Study

- Areas of potential change
- Areas of alignment
- Areas needing further exploration





What We Heard - Areas of Potential Change



McKenzie

What We Heard - Areas of Alignment

Christmas Hill

We heard that there should be little or no change in this area due to concerns related to habitat conservation, environmentally sensitive areas, and ecosystem preservation. Any future development in this area should not encroach into park area.





Ambassador Park

Citing the lack of diverse housing options in the area, we recieved clear direction to explore additional density along the south and east ends of Ambassador Park through the addition of low rise building forms (e.g. neighbourhood townhomes).





Saanich Operations Centre

We recieved clear direction to develop the Saanich Operations Centre site and the parcels to the north cohesively as part of the larger Quadra McKenzie Centre redevelopment – ensuring alignment in built form, public realm, and development objectives.

Public realm and mobility improvements should include the addition of new parks and plazas, better connection to Lochside Regional Trail, and the potential daylighting of Blenkinsop Creek.









Gordon Head Rd. & McKenzie

We recieved clear direction to designate this area as a new Centre with densities similar to Quadra McKenzie and University Centres to provide the amount of housing, services and amenities needed in this area. Additional density north to Feltham could also be offered, adding much needed housing for families and students.

Public realm and mobility improvements should include increasing connections through the University green belt.











Swan Lake

We heard that there should be little or no change in this area due to concerns related to habitat conservation, environmentally sensitive areas, and ecosystem preservation. Traffic congestion and other transportation and mobility network issues were also identified as concerns.









Corridor (Michilanisc) 6-8.
Corridor (Michilan) 5Missel Institutional
Missel Employment (Lew/Michilanis)
Agricultual Corennescial

Agricultural Commercial
Neighborhood Homes I

Boundary

CMS Sub Area
CMS Soudy Area
Trails and Roads

- Major
- Collector
- Residential
- Private
- Galloping Goose Regional Trail

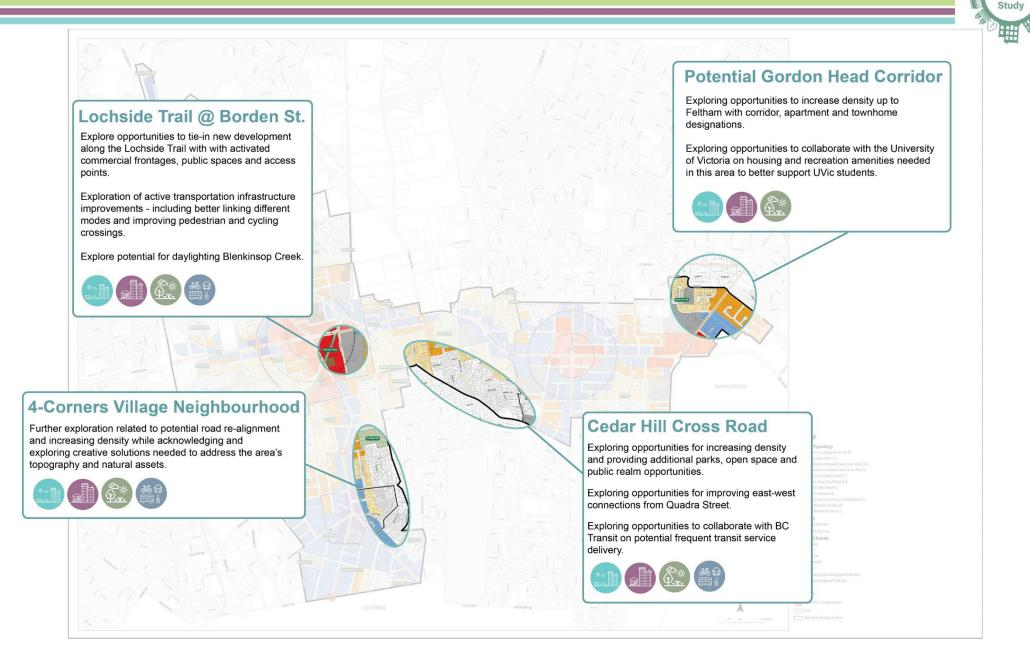
Galleping Goose Regional Trail (L5)

General

Ă



What We Heard - Areas Needing Further Exploration





Workshop Structure

Discussion Topics





Topic 1: Quadra Corrido North



Topic 2: Hubs



Topic 3: Interface between developments, parks, open spaces and trails



Today's Workshop





- Three topics
- Facilitated by staff
- Everyone will have a chance to discuss each of the three topics
- Each group will build on the last group's work




Today's Workshop





Mobility Network
Structure







Key Intersection Concepts



Corridor Designs







Next Steps + Upcoming Engagement Opportunities



Coming Up



- Online Feedback Opportunities available at Saanich.ca/QMS
- Two Identical Online Wrap Up Workshops:

Wednesday, February 7, 2024

- o Option 1: 12:00 p.m. 1:30 p.m.
- o Option 2: 6:30 p.m. 8:00 p.m.
- Saanich.ca/QMS

